ISSN: 1976-7277

A GPS-less Framework for Localization and Coverage Maintenance in Wireless Sensor Networks

Imen Mahjri^{1,3}, Amine Dhraief¹, Abdelfettah Belghith^{2,*}, Khalil Drira³ and Hassan Mathkour²

¹HANA Lab, ENSI, University of Manouba
Manouba 2010, Tunis, Tunisia
[E-mail: imen.mahjri@hanalab.org, amine.dhraief@hanalab.org]

² College of Computer and Information Sciences, Kind Saud University
Riyadh 11543, Saudi Arabia,
[E-mail: abelghith@ksu.edu.sa, mathkour@ksu.edu.sa]

³ LAAS-CNRS, University of Toulouse
Toulouse 31400, France
[E-mail: khalil.drira@laas.fr]

*Corresponding author: Abdelfettah Belghith

Received May 10, 2015; revised August 9, 2015; accepted September 3, 2015; published January 31, 2016

Abstract

Sensing coverage is a fundamental issue for Wireless Sensor Networks (WSNs). Several coverage configuration protocols have been developed; most of them presume the availability of precise knowledge about each node location via GPS receivers. However, equipping each sensor node with a GPS is very expensive in terms of both energy and cost. On the other hand, several GPS-less localization algorithms that aim at obtaining nodes locations with a low cost have been proposed. Although their deep correlation, sensing coverage and localization have long been treated separately. In this paper, we analyze, design and evaluate a novel integrated framework providing both localization and coverage guarantees for WSNs. We integrate the well-known Coverage Configuration Protocol CCP with an improved version of the localization algorithm AT-Dist. We enhanced the original specification of AT-Dist in order to guarantee the necessary localization accuracy required by CCP. In our proposed framework, a few number of nodes are assumed to know their exact positions and dynamically vary their transmission ranges. The remaining sensors positions are derived, as accurately as possible, using this little initial location information. All nodes positions (exact and derived) are then used as an input for the coverage module. Extensive simulation results show that, even with a very low anchor density, our proposal reaches the same performance and efficiency as the ideal CCP based on complete and precise knowledge of sensors coordinates.

Keywords: WSNs, integrated localization and sensing coverage, GPS, transmission range

A preliminary version of this paper appeared in ANT 2014, June 2-5, Hasselt, Belgium. This version includes a concrete enhancement of the original specification of AT-Dist in order to guarantee the necessary localization accuracy required by CCP. Furthermore, we allowed anchors to vary their transmission ranges. Extensive simulations results are included to ascertain the performance of the integrated system.

1. Introduction

Wireless sensor networks (WSNs) are an active research and commercial area of interest [1]. A WSN usually consists of a large number of small, low-cost sensor nodes that cooperate with each other to monitor the physical word. Applications of wireless sensor networks are virtually limitless. They include among others, industrial control and monitoring, target tracking and surveillance, home automation and health care. This diversity of applications and domains gives rise to many important issues and requirements that need to be effectively treated during the design of WSN protocols. Sensing coverage and localization are two of the most fundamental and challenging problems in wireless sensor networks.

Sensing coverage reflects how well a sensor network is able to monitor or track a given field of interest. It is considered as one of the most critical measures of performance or service quality offered by a WSN [2]. So far, several sensing coverage protocols have been proposed [3]. Throughout the diversity of research works in this topic, major interests focused purely on the coverage problem under the restrictive assumption that each deployed node is equipped with a GPS receiver that provides it with its precise location. However, in a real life situation, adding a GPS receiver to each deployed node is infeasible and nonpractical for several reasons. First, in a dense network with a large number of nodes, the manufacturing cost of GPS modules is very significant. Moreover, the size of a GPS receiver may be very large for many applications using extremely small sensor devises. Lastly, the power consumption caused by the GPS receiver impact severly the battery lifetime, which is inherently contradictory to the nature of sensor nodes. An alternative solution to GPS is consequently highly needed.

In the meanwhile, several localization algorithms have been proposed to enable sensor nodes to autonomously determine their positions without relying on GPS capabilities [4]. Such algorithms enable sensor nodes to estimate their positions with some degree of precision. Typically, a small number of nodes, called anchors, know their own locations by either human intervention or GPS devices. The remaining majority of nodes, called unknowns, ignore their positions. Based on anchor nodes information, localization algorithms attempt to derive the locations of as many unknown nodes as possible.

In spite of the tight relation between them, sensing coverage and localization protocols have been discussed and evaluated separately. In this paper, we present the design and analysis of a novel framework which treats both sensing coverage and localization in a synchronized way. With this integration, the sensing coverage algorithm will no longer depend on GPS services. We particularly choose to integrate the well-known coverage maintenance protocol CCP [5] with an improved version of the localization algorithm AT-Dist [6]. The original specification of AT-Dist is modified in order to guarantee the necessary localization accuracy required by CCP. Notably, we assume that anchor nodes are able to dynamically increase their transmission range in order to ameliorate positions estimation. The main contributions of this paper are: (1) the proposal of an enhanced version of the AT-Dist localization algorithm and its performance evaluation and improved efficiency as compared to the original AT-Dist algorithm through extensive simulation tests. (2) the calibration of the different CCP timers. Indeed, in spite of the significant influence of these timers on the algorithm performance, the authors in [5] did not present sufficient recommendations on their setting, neither did they specify the values of the different used timers in their simulations. (3) the proposal of a new GPS-less framework for an integrated localization and coverage maintenance. The proposed

framework yields key insights for handling GPS-less localization and coverage in a unified framework in contrast to the existing approaches that addressed these two issues separately.

The remainder of the paper is structured as follows. Section 2 reviews related works on sensing coverage and localization in wireless sensor networks. Section 3 gives a description of the Coverage Configuration Protocol CCP and presents recommendations on how to appropriately set its different timers. Section 4 explains the Distance Based Approximation Technique AT-Dist. Section 5 describes and studies the performance of the enhanced version of AT-Dist, describes the proposed framework, studies its performance, discusses its potential security threats and shows how to deal with them. Section 6 concludes the paper.

2. Related Works

In the following section, we first detail the sensing coverage strategies in wireless sensors networks. Then, we give an overview of localization algorithms.

2.1 Sensing Coverage

Sensing coverage quantifies how well an area of interest is covered by the deployment of a given sensor network. In the literature, the coverage problem has been formulated in various ways. A location in an area A is said to be covered by a sensor s_i if it is within the sensing range of s_i . A location in A is said to be k-covered if it is covered by at least k ($k \ge 1$) sensors. Depending on the coverage objectives and applications, coverage techniques can be classified into three types: point (target) coverage, barrier coverage, and area coverage.

2.1.1 Point Coverage

In the point coverage problem, the objective is to cover a set of discrete points (targets). This type of coverage is mainly used in military applications. In a friendly and an accessible environment, a set of sensor nodes can be deterministically placed to cover the target points. In this way, the objective of a deterministic node placement is to find the minimum number of sensors to be deployed and determine their locations such that the envisioned target points are covered. Several works have focused on the planning of sensor positioning [7-9]. In [8] authors proposed a spanning tree-based algorithm that calculates the optimal nodes placement while maintaining the connectivity of the deployed sensors. First, the algorithm constructs the spanning tree over the set of targets, and then consecutively chooses sensors' locations on the tree (the vertices or along the edges) that guarantees both coverage and connectivity at each step. In [7, 9], optimization techniques are used to model and solve the node placement problem. In a harsh and a hard-access environment, the only way to deploy a sensor network is through randomly scattering a large number of sensor nodes. For example sensors can be dropped from a plane. In such a deployment, a target point may be unnecessarily covered by more than one single sensor node. In order to reduce the energy consumption and consequently the sensor network lifetime, it would be interesting to switch off the unnecessary nodes. The sensors can be divided into a collection of disjoint sets such that every set can satisfy the coverage requirement. These sets are then successively activated one by one. The objective of this approach is to maximize the number of disjoint sets. In [10] authors presented a theoretical analysis for this approach and then proposed a heuristic for the disjoint set covers computation based on a mixed integer programming formulation.

2.1.2 Barrier Coverage

The concept of barrier coverage was firstly discussed by [11] in the context of robotic sensors. The objective of barrier coverage is to minimize the probability of undetected penetrations across the sensor field. In [12-14], the problem of finding penetration paths is studied. A penetration path is a trajectory spanning from one side to the opposite side of the sensor field. For example, given a deployed network, a defender needs to recognize the path along which an intruder may not be detected and take its appropriate measures. In [13], based on computational geometry and Voronoi diagrams, the authors proposed polynomial algorithms to find the maximal breach path and the maximal support path. On the maximal breach path the chance of detecting an intruder is minimized, however on the maximal support path the chance of detecting an intruder is maximized. In [15-17], the authors studied the concept of *k*-barrier coverage of a belt region. A belt region is *k*-barrier covered if any crossing path intersects with the sensing areas of at least *k* distinct sensors. Authors in [15] proposed an efficient algorithm that determines whether a region is *k*-barrier covered and established a deterministic deployment pattern to achieve *k*-barrier coverage. In [17] authors introduced new techniques to derive reliable density estimates for achieving barrier coverage.

2.1.3 Area Coverage

The most studied coverage problem is the area coverage problem where the whole area of interest has to be covered. Several works have focused on the area coverage problem. [18, 19] addressed the problem of determining the critical sensor density for complete area coverage. The critical sensor density gives an estimation of the minimum number of sensors required to achieve the coverage of the entire region. Authors in [19] presented a grid strategy to find the number of disks required to cover a given area. In [18] the authors designed a set of optimal placement patterns to achieve both coverage and connectivity in 3D sensor networks. Other works addressed the sensor activity scheduling problem [5, 20-22]. In random sensor deployments, the number of deployed nodes is much higher than needed. An energy efficient mechanism in such a redundant deployment is to schedule the activation and deactivation of sensor nodes, allowing redundant node to sleep as long as possible. In [20], the authors proposed to divide the sensors into disjoint sets, such that every set fully covers the monitored area, and then successively activated these sets. The authors of [5, 21, 22] proposed distributed and localized node scheduling algorithms. In such algorithms each node decides upon its state based on its neighbours states and locations. Although the three aforementioned coverage strategies have different objectives (covering a point, a hole area or a path), they all make the same assumptions on the available information about the sensor network. They mainly assume that sensor nodes have their exact geographic location information through on board GPS receivers. The positions of sensor nodes are consequently a basic input for sensing coverage algorithms.

2.2 Localization Techniques

The assumption that all the deployed nodes are provided with GPS supplying them with their exact locations, is often unwarranted. Instead, localization techniques may be used to discover nodes positions. In localization algorithms, a few number of anchor nodes are generally assumed to know their own coordinates (through manual configuration or GPS for instance) and other nodes' coordinates are derived based on these anchor nodes and some particular node localization techniques. Based on their computational organization and the information

required for the positions estimation, localization algorithms can be classified into two ways: centralized vs. distributed or range-based vs. range-free.

2.2.1 Centralized vs. Distributed Localization

Centralized localization algorithms are designed to run on a sufficiently powerful central base station. First, the base station collects the environmental information from the different sensor nodes. Then, based on the collected information, it computes the position of each sensor node and feed them back to respective nodes. Centralized algorithms eliminate the problem of nodes' computational limitations; whereas they introduce a large communication cost due to transporting data to and from the base station. Hence, centralized algorithms are only suitable for small networks. The Multidimensional Scaling-MAP (MDS-MAP) [23] and the Semi-Definite Programming (SDP) [24] are two popular centralized localization algorithms. In contrast, distributed algorithms are designed to run on each node. Sensor nodes use inter-nodes communications to get their positions in the network. Due to the lack of global information, distributed localization is usually less accurate than the centralized one but it considerably reduces communication costs. The Approximate Point In Triangulation (APIT) [25], the Distance Vector Hop (DV-Hop) [26], the Sum-Product Algorithm over a Wireless Network (SPAWN) [27] and the method proposed in [28] are representative proposals in this category.

2.2.2 Range-based vs. Range-free Localization

Range-based algorithms use internodes distances or angles to estimate nodes' positions. They use special measurements such as the time of arrival (TOA) [29], the angle of arrival (AOA) [30] and the received signal strength (RSS) [29] to calculate the distance or angle separating two sensors. RSS-based techniques depend on the fact that the radio signal strength attenuates with distance. With the radio attenuation information, a receiving node is able to calculate its distance to the transmitting node. In the TOA-based ranging techniques, the distance separating a receiver from a sender is calculated through multiplying the propagation time by the speed of the signal. AOA-based techniques typically rely on the use of radio or microphone arrays to estimate the angle separating the receiver from the transmitter. The Ad Hoc Positioning System using Angle of Arrival (APS-AOA) [30] and the Distance based Approximation Technique (AT-Dist) [6] are examples of range-based localization algorithms. Range-free localization algorithms make no assumption about the availability of inter-nodes distances or angles to estimate locations. They instead rely on topology and connectivity information assuming an isotropic network where the hop count between nodes is proportional to their distance. The Centroid [31], the Convex Position Estimation (CPE) algorithm [24] and the cluster-based MDS (CMDS) [32] are examples of range-free localization algorithms. Because of the absence of range information, the positions estimations obtained by the rangefree algorithms are usually less accurate than those obtained by the range-based algorithms. However, on the other hand, range-based techniques are generally more complex.

3. The Coverage Configuration Protocol

The Coverage Configuration Protocol CCP is a distributed area coverage protocol for dense wireless sensor networks [5]. It achieves energy conservation by scheduling redundant nodes to sleep while still preserving the sensing coverage of the entire monitored area. In this section, we first describe the state transition diagram of CCP and then analyze the impact of the

different CCP timers on the algorithm performance and give recommendations on their appropriate setting.

3.1 The CCP State Machine

Nodes running CCP have mainly three operation states: ACTIVE, SLEEP and LISTEN. Each node uses the K-coverage eligibility algorithm [5] to determine its eligibility and dynamically switches its state when its eligibility changes. In particular, given a requested coverage degree K, a node is ineligibility to be in the active state if every location within its coverage range is already K-covered by its neighbouring active nodes. All nodes are initially in the ACTIVE state. An active node periodically (each T_h) advertises its location and evaluates its eligibility. When a zone exceeds the required coverage degree due to a high density, redundant active nodes will find themselves ineligible and turn into the SLEEP state. A sleeping node periodically wakes up (each T_s) and enters a T_l seconds long LISTEN state. During the LISTEN state, a node collects information about its sensing neighbours, re-evaluates its eligibility and decides whether to return to SLEEP mode or to turn into the ACTIVE state. Over time, some nodes may die and create coverage voids. In this situation, some neighbouring nodes in the SLEEP state will find themselves eligible and turn into the ACTIVE mode to cover these voids. As these decisions are done in a distributed way, there could be incompatible state transitions in the neighbourhood. For example, several nodes in the LISTEN state may simultaneously decide to become ACTIVE to cover the same void leading to an unnecessarily redundant coverage. Moreover, several neighbouring active nodes may simultaneously decide to switch to the SLEEP state. In this case, each node will mistakenly believe that its neighbours are still active covering its sensing zone. The coverage degree will consequently decrease below the required level. Two intermediate states JOIN and WITHDRAW and two back-off timers T_j and T_w are considered to prevent simultaneous transitions from LISTEN to ACTIVE and from ACTIVE to SLEEP, respectively.

3.2 CCP Timers

The choice of the values of the timers T_w , T_j , T_l , T_s and T_h significantly influences the performance of CCP, however, the authors in [5] did not provide any recommendations on how to accurately set them. In the following, we detail the impact of these timers on the CCP and propose recommendations for their appropriate setting.

- Withdraw timer (T_w) and join timer (T_j) : the withdraw timer and the join timer should be both randomized in order to avoid contention between several nodes deciding to join or withdraw. Each node randomly and uniformly chooses these timers from the interval $[0, T_w^{\text{max}}]$ and $[0, T_j^{\text{max}}]$, respectively. T_w^{max} and T_j^{max} , which represent the maximal values of the withdraw and join timers, have to be set according to the network density. In particular, in dense networks the values of T_w^{max} and T_j^{max} should be increased to provide nodes with enough time to collect the WITHDRAW or JOIN messages from their crowded neighbourhood.
- Listen timer (T_l) : the listen timer should be long enough to collect messages from neighbouring nodes. Among messages, HELLO messages are the most crucial for the K-coverage eligibility algorithm execution. T_l should consequently be set as, $T_l = c \times T_h$, where $c \ge 1$ is a constant.

- Sleep timer (T_s) : with a large sleep timer, coverage voids may appear in the network. These voids can't be promptly covered due to the extended hibernation of nodes. However, a long sleep timer would conserve nodes energy and consequently increase the network lifetime. With a short sleep timer, the network topology can be very dynamic which may disturb nodes from providing application requirements. Moreover, a shorter sleep duration induces less energy conservation.
- Hello timer (T_h): the hello timer affects CCP execution time. A short hello timer enables nodes to rapidly collect neighbours information and decide upon their states. However, a short hello timer means a frequent HELLO messages broadcasting and consequently a high communication overhead.

4. The Distance Based Approximation Technique

The Distance Based Approximation Technique AT-Dist is a distributed, distance based localization algorithm. AT-Dist assumes that all sensor nodes have an identical transmission range *R* and that each node is able to compute its distances to its neighbours when it receives signals. Nodes running AT-Dist first use the distance estimation technique Sum-Dist to estimate distances to anchors and then approximate their positions using this distance information. In this section we give a description of AT-Dist.

4.1 Sum-Dist

In Sum-Dist every anchor broadcasts a message including its identity, coordinates, and a path length set to zero. Each receiving node calculates the range from the sender (via RSS or TOA), adds it to the path length and broadcasts the message. Hence, each unknown node in the network can obtain a distance estimation and the position of every anchor. Obviously, only the shortest distance will be conserved. If i_1, i_2, \dots, i_n are the intermediate nodes from the anchor a to the unknown node a, then the estimated distance \hat{d}_{aa} between a and a is:

$$\hat{d}_{au} = d_{ai_1} + d_{i_1 i_2} + \dots + d_{i_n u}$$
 (1)

Where \hat{d} represents the estimated distance returned by Sum-Dist.

4.2 Positions Estimation

For each anchor a, an unknown node u draws one or two circles:

- If u and a are neighbours, then u deduces that it is on the circle centred in a and of radius d_{au} .
- If u and a are not neighbours then u deduces that it is not inside the circle centred in a and of radius R. In addition, u knows the estimated distance \hat{d}_{au} . Since $d_{au} \leq \hat{d}_{au}$ (triangular inequality) then u deduces that it is inside the circle centred in a and of radius \hat{d}_{au} .

The intersection of these circles provides a zone Z_u containing u. The unknown node u estimates its position as the centroid of this zone.

If we note:

- Λ: the set of anchors
- $\aleph_{\Lambda}(u)$: the set of neighbour anchors for an unknown node u
- $\overline{\aleph}_{\Lambda}(u)$: the set of non-neighbour anchors for an unknown node u
- χ : the set of all possible coordinates in the network

For each unknown node u, Z_u is obtained as follow:

$$Z_{\aleph_{\Lambda}(u)} = \bigcap_{a \in \aleph_{\Lambda}(u)} \left\{ (x_i, y_i) \in \chi \, \middle| \, (x_i - x_a)^2 + (y_i - y_a)^2 = d_{ua}^2 \right\}$$
 (2)

$$Z_{\overline{\aleph}_{\Lambda}(u)} = \bigcap_{a \in \overline{\aleph}_{\Lambda}(u)} \left\{ (x_i, y_i) \in \chi \, \middle| \, R^2 < (x_i - x_a)^2 + (y_i - y_a)^2 \le \hat{d}_{ua}^2 \right\}$$
(3)

$$Z_{u} = Z_{\aleph_{\Lambda}(u)} \cap Z_{\overline{\aleph}_{\Lambda}(u)} \tag{4}$$

5. Integrated Localization and Coverage Configuration

In this section, we first describe and study the performance of a new version of AT-Dist. Unlike the original version of AT-Dist which assumes that all sensor nodes have an identical transmission range R, we consider that anchor nodes have a different transmission range than that of unknown nodes. Then, we present our proposed framework: we describe a simple yet an efficient approach for integrating the new version of AT-Dist with CCP to provide both localization and sensing coverage. After, we study the performance of the proposed framework and compare it with the ideal classical case where all nodes are supposed to be equipped with military GPS receivers providing them with their precise coordinates. We also discuss the security threats that may affect the proposed framework and show how to deal with them. We finally study the impact of the CCP most crucial timers on our proposed framework performance.

5.1 AT-Dist with Variable Anchor transmission Range

We propose here to study the performance of AT-Dist under a new specification. Unlike the original specification of AT-Dist [6], we consider two different transmission ranges R_a and R_u . R_a is the anchors transmission range and is identical among all anchors. R_u is the unknown nodes transmission range and is identical among all unknowns. Thus, the expression in Eq(3) becomes:

$$Z_{\overline{\aleph}_{\Lambda}(u)} = \bigcap_{a \in \overline{\aleph}_{\Lambda}(u)} \left\{ (x_i, y_i) \in \chi \mid R_a^2 < (x_i - x_a)^2 + (y_i - y_a)^2 \le \hat{d}_{ua}^2 \right\}$$
 (5)

Our simulations are performed using the OMNET++ simulator. We use a square area of 100m \times 100m, where 200 nodes are randomly placed using a uniform distribution. Among nodes, we randomly select α anchors with α varying from 2 to 40 which corresponds to a percentage of anchors varying from 1% to 20% respectively. The unknown nodes transmission range R_u is fixed to 14m. Furthermore, we propose to set the anchors transmission range R_a respectively to 14, 20, 30 and 40m. We do not use special measurements such as Time-Of-Arrival (TOA) or estimated Received Signal Strength (RSS) to calculate the distance separating two neighboring nodes. Rather, we assume that each node already knows the distances to its neighbours. Each scenario is performed 100 times in order to obtain a small variance.

We consider the following metrics:

- The average localization error: the average localization error is the sum of the localization errors of all nodes divided by the total number of nodes. Localization errors are normalized to the unknown nodes transmission range R_u . For example an error of 0.5 means that a distance of half R_u separates the real and the estimated position.
- **The required number of anchors**: the required number of anchors is the minimum number of anchors required to reach a given average localization error.

Fig. 1 portrays the average localization error as a function of the anchors used and for different anchor transmission range R_a . There are four curves representing respectively the average localization error when R_a is equal to 14, 20, 30 and 40m. On the horizontal axis we vary the number of anchors α from 2 to 40. This figure shows that, for the same R_a , the average localization error decreases as the number of anchors increases. For example, for R_a =20m, the average localization error is of $0.82R_u$ in a network containing 6 anchors, it decreases to reach $0.37R_u$ in a network containing 12 anchors and $0.16R_u$ in a network containing 24 anchors. This figure also shows that, for the same number of anchors, the average localization error decreases as the anchors transmission range R_a increases. For instance, for a number of anchors equals to 10, the average localization error is of $0.61R_u$ with R_a =14m and it drops to $0.14R_u$ with R_a =40m.

Moreover, when comparing two different curves in **Fig. 1**, for example the curve for R_a =20m and R_a =40m, we notice that increasing the anchors transmission range has a stronger improvement effect on the average localization error than increasing the number of anchors. For R_a =20m and with 16 anchors the average localization error is of $0.25R_u$. When doubling the transmission range (i.e., R_a =40m) and dividing the number of anchors by 2 (i.e.,8 anchors), we reach an improved localization error of $0.20R_u$. This result is expected because the anchors

density
$$D_a = \frac{\alpha \times \pi \times R_a}{Area\ Surface}$$
, linearly increases with the number of anchors and squarely

increases with the transmission range.

It is also interesting to note that after a certain critical density D_C , the average localization error is slightly improved. If we consider the results for R_a =40m, we notice that the error rate is barely improved after α =18. Similarly, if we consider the results for R_a =30m, we notice that the average error merely decreases after α =32. The critical density is consequently

$$D_C = \frac{18 \times \pi \times 40}{100 \times 100} = \frac{32 \times \pi \times 30}{100 \times 100} = 9.0432$$

In Fig. 2, we plot the required number of anchors to reach a certain error bound under different anchors communication ranges (R_a =14, 20, 30 and 40m) and different error bounds (Ω =0.05 R_u , 0.1 R_u , 0.2 R_u and 0.4 R_u). As expected, for the same error bound Ω , the required number of anchors decreases as the anchors communication range increases. For example, to reach an average localization error less than or equal to Ω =0.1 R_u , we require 48 anchors with a communication range R_a =14m, 35 anchors with a communication range R_a =20m, 31 anchors with a communication range R_a =30m and only 13 anchors with a communication range R_a =40m.

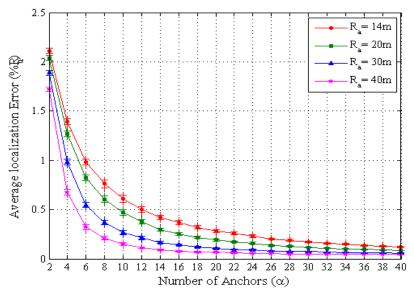


Fig. 1. Average localization error under different number of anchors α for different anchors transmission ranges R_{α}

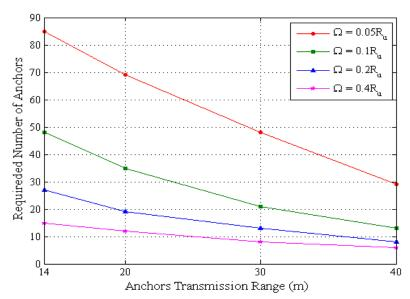


Fig. 2. Required number of anchors under different anchors communication ranges and different error bounds

Overall, previous simulations show the positive effect of increasing the transmission range of AT-Dist anchors. Increasing anchors transmission rangenotably decreases the number of required anchors and increases the localization accuracy.

5.2 The Framework Description

The proposed framework [33] consists in inserting the localization phase just before the scheduling phase. The localization and the scheduling phases are synchronized in a way that active nodes do not participate in the scheduling process until all deployed nodes are well localized. Fig. 3 describes the design of the proposed framework. In the beginning (phase 0), a large number of nodes are randomly dispersed over the area of interest where only a small number of nodes (anchors) are aware of their positions. Then, the localization algorithm is executed (phase 1). At the end of the localization phase, all the deployed sensors are aware of their positions. After that, the scheduling process is applied (phase 2). At the end the scheduling phase, the redundant sensors are set to the sleep mode while the remaining ones stay active to provide a continuous service (phase 3). In static sensor networks, the process periodically turns back to phase 2 and another set of active nodes is chosen. In particular, during the stable phase, some active nodes may fail causing then coverage voids. These voids will be covered during the next scheduling phase by the neighbouring nodes formerly in the SLEEP state. In the case of mobile sensor networks, the process periodically (each T_p) turns back to phase 0 in order to first re-localize sensors and then choose a new set of active nodes. T_p depends on the mobility of the sensor network. In a highly mobile sensor network, T_p should be set to a small value in order to have a fresh and accurate localization. Similarly, if new nodes join the network, the localization process should be first performed to localize the new nodes and re-localize the already existing nodes (location estimations may be different with a different number of nodes). After that, the scheduling process is applied. In this paper, we assume that all sensor nodes are static. The proper setting of T_p is left to a future work.

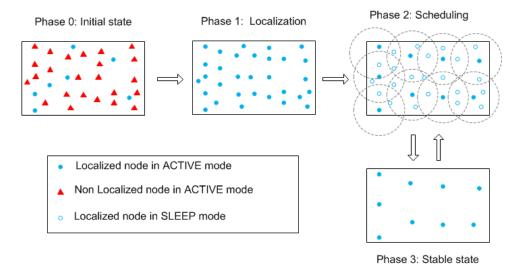


Fig. 3. Integrated framework for localization and coverage maintenance

5.3 The Framework Performance Evaluation

We implement the proposed framework in the OMNET++ simulator. Sensor nodes are uniformly distributed in a $100m \times 100m$ square area. The deployed number of nodes is 200. The nodes have the same initial transmission range of 14m. The sensing range is fixed to 10m and is identical among sensor nodes. The requested coverage degree is K=1. CCP timers are set as follows: $T_h = 3s$, $T_w^{\text{max}} = T_j^{\text{max}} = 0.5s$, $T_l = 2 \times T_h = 6s$ and $T_s = 100s$. All experimental results are averages of 100 simulation runs. The performance metrics of interest are:

- The number of active nodes: the number of active nodes is the number of on-duty nodes that the coverage protocol selects to maintain coverage. The lower the number of on-duty nodes is, the better is the ability of the algorithm to conserve energy and consequently to prolong the network lifetime.
- The coverage ratio: the coverage ratio is the ratio of the covered area to the total monitored area. The coverage is measured as follow: we divide the monitored area into small grids. A grid is considered covered if its center is covered. The coverage ratio is hence defined as the ratio of the number of covered grids to the total number of grids. A coverage ratio close to 1 indicates the good capacity of the coverage maintenance protocol to preserve the entire area coverage.
- The achieved coverage degree: the achieved coverage degree is the average coverage degree of all grids. The coverage degree of a given grid is the number of active nodes covering it. An achieved coverage degree much larger than the required coverage degree *K* indicates an unnecessary coverage redundancy.

The number of selected active nodes, the coverage ratio and the achieved coverage degree are recorded after the scheduling process is completed. Next, we study the effects of varying the number of anchors as well as the anchors transmission range R_a on these metrics.

In Fig. 4, we plot the number of active nodes that CCP selects to maintain coverage under each of the two localization techniques GPS and ATDist. Three curves are provided. The curve labeled CCP + GPS represents the number of selected active nodes when each deployed node is supposed to be equipped with a very precise military GPS, meaning that the curve CCP + GPS represents a network with 100% of anchors. The curves labeled CCP + AT-Dist represent the number of selected active nodes by the proposed framework (when AT-Dist is used to localize nodes). In this case, the number of anchors is varied from 2 to 40. In the curve CCP + AT-Dist (R_a =30m), during the localization phase, anchor nodes increase their transmission range R_a from 14m to 30m in order to ameliorate the positions estimations and then go back to the initial transmission range (i.e., 14m) during the scheduling phase. From this figure, we can see that the use of AT-Dist for localization instead of the GPS leads to an increase in the number of active nodes. This increase is especially observed when AT-Dist uses a small number of anchors. With GPS localization, CCP selects 94 active nodes to maintain the region coverage. With AT-Dist localization, for R_a =30m, CCP selects 135 nodes when 2 anchors are used, that is 40 nodes more than with GPS localization. The number of active nodes decreases continuously to reach 95 with 28 anchors. This figure also shows that the number of active nodes under AT-Dist localization with R_a =14 is greater than that obtained with R_a =30m. The increase in the number of active nodes is therefore due to the localization errors induced by AT-Dist. Indeed, the lower is the number of anchors or the anchors

transmission range, the poorer are the localization algorithm position estimations. It is important to notice that for R_a =30m and above α =28, which corresponds to anchors density of 7.9 and an average error of $0.07R_u$ (**Fig. 1**), the number of active nodes using AT-Dist localization is almost the same as that obtained using GPS. This means that, under AT-Dist localization and with an average error less or equal to $0.07R_u$, CCP selects the same number of active nodes than with GPS localization. This result is consistent with the results obtained in papers [34] and [35] where it has been proved that, after a certain bound, localization errors lead to an increase in the number of active nodes.

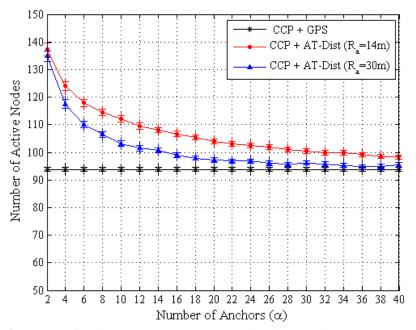


Fig. 4. Number of active nodes under the two localization techniques GPS and AT-Dist

Fig. 5 plots the coverage ratio provided by CCP under each of the two localization techniques AT-Dist and GPS. From this figure, we notice that CCP is able to provide a good coverage ratio under both AT-Dist and GPS. It keeps a coverage ratio close to 99%. Localization errors have a negligible effect on the coverage ratio. Even with 2 anchors, when the position prediction of AT-Dist is not very precise, the coverage ratio decreases by less than 0.6% in comparison to that obtained by using GPS localization. This result can be explained by the fact that, when CCP uses AT-Dist with a low number of anchors, the number of selected active nodes is more than the necessary (**Fig. 4**). These redundant active nodes will further cover the monitored area. On the other hand, when CCP uses AT-Dist with an enough high number of anchors, AT-Dist provides sufficiently accurate positions that enable CCP to select the necessary and the exact set of active nodes guaranteeing the monitored area coverage.

Fig. 6 depicts the achieved coverage degree. From this figure, we can see that the achieved coverage degree using AT-Dist is greater than that using the GPS and this degree decreases as the number of anchors α or the anchors transmission range R_a increases. When CCP uses GPS it achieves a coverage degree equals to 2.69, however when it uses AT-Dist with R_a =30m it achieves a coverage degree equals to 3.83 with 2 anchors and 2.72 with 28 anchors. This result conforms to the result obtained in **Fig. 4**. Indeed, when the number of selected active nodes increases the achieved coverage degree increases accordingly.

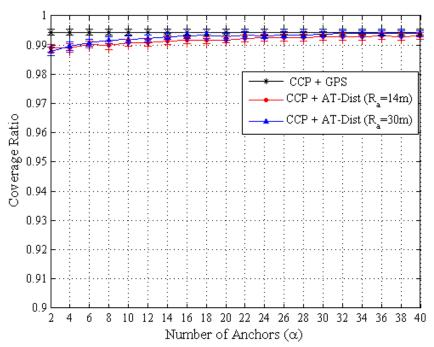


Fig. 5. Coverage ratio under the two localization techniques GPS and AT-Dist

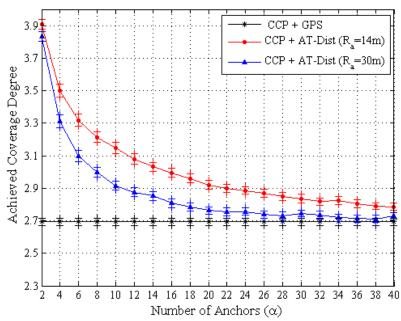


Fig. 6. Coverage degree under the two localization techniques GPS and AT-Dist

In summary, the key results of our experiments are (1) The proposed framework performs well in terms of coverage ratio. It guarantees a coverage ratio close to 99% even with a very low anchors density (2) Beyond a density of anchors of 7.9, the proposed framework can select the same necessary and exact set of active nodes as that selected when GPS localization is used. This density can be easily reached either by increasing the number of anchors or idealy by just increasing the anchors transmission during the localization phase.

In our simulations, we have supposed that sensor nodes are deployed in a trusted environment. However, wireless sensor networks are sometimes deployed in harsh and unattended environments, thereby exposing the localization process to several security attacks that may distort the location estimations. An attacker can jam, inject false data and spy on communication. For example, an attacker can erroneously alter the hop counts and the range measurements of the received localization messages or even mimic anchor nodes and broadcast fake locations. In such an untrusted environment, we propose the use of SecAT-Dist [36] the secure version of AT-Dist. SecAT-Dist has the same general localization principle than AT-dist. It secures the localization process by using a lightweight security scheme that combines a RC4-based hash function enabling the authentication of the received location messages and a symmetric encryption system protecting the location information from being selfishly and erroneously altered.

5.4 Timing Considerations

The behaviour of the proposed framework is influenced by the choice of the different CCP timers. Next, we study the impact of the CCP most crucial timers Th and Ts on our proposed framework.

The considered number of anchors is $\alpha = 40$ and the anchor transmission range during the localization phase is Ra=30m. In **Fig. 7**, we plot the number of active nodes as a function of time under two different hello timers Th=3s (a) and Th=8s (b). The remaining timers are fixed

as follows: $T_w^{\text{max}} = T_j^{\text{max}} = 0.5$ s, Tl=8s and Ts=50s. The number of active nodes is sampled from the simulations every second. The time t=0s corresponds to the time of the end of the localization phase and the beginning of the execution of CCP. The fluctuations in the plot correspond to the scheduling phases (phase 2 in **Fig. 3**). As we can see from this figure, the longer is the hello timer Th , the longer is the duration of the scheduling phases. For example, the second scheduling phase lasted 6 seconds with Th=3s and 23 seconds with Th=8s. Indeed, with a short hello timer, sensor nodes can rapidly receive neighboring nodes information and decide upon their sates. This rapid decision is nevertheless at the cost of a higher communication overhead: the recorded average number of sent packets per node is 43.8 packets with Th=3s and 18.6 packets with Th=8s.

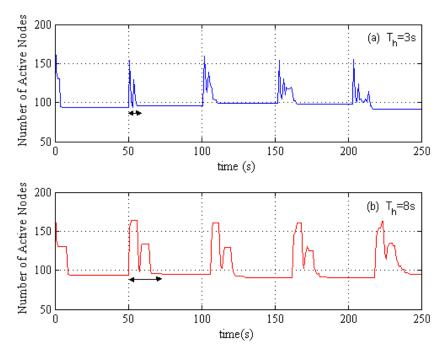


Fig. 7. Number of active nodes over time under different hello timers

In Fig. 8, we plot the number of active nodes as a function of time under two sleep timers

Ts=40s (a) and Ts=100s (b). We set the other timers as follows: $\frac{T_w}{w} = \frac{T_j}{j} = 0.5$ s, Tl=6s and Th=3s. This figure shows that the longer is the sleeping time, the more stable is the network topology: there were 6 scheduling phases and hence 6 different topologies with Ts=40s and only three scheduling phases with Ts=100s. Long sleeping times are preferred to guarantee a stable topology but this is not the case for sensing coverage in a failure prone environment. Fig. 9 illustrates the coverage ratio under the two sleeping times Ts=40s and Ts=100s. Starting from t=25s, we artificially inject node failures with a rate of 1 failure per 2 seconds. As observed from this figure, the sleeping time Ts=40s provides a better coverage than Ts=100s. This is due to the fact that, after t=350s, the majority of the nodes have failed and consequently all the remaining nodes will turn into the ACTIVE state. With no sleeping nodes in the network, the framework will be independent of Tl.

From **Fig. 8** and **Fig. 9**, we can conclude that the choice of Ts is a trade-off between a stable topology and a better coverage. A possible method for limiting this trade-off may be by setting the sleep timer to the average nodes lifetime.

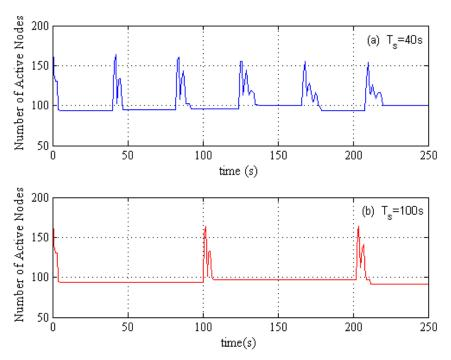


Fig. 8. Number of active nodes over time under different sleep timers

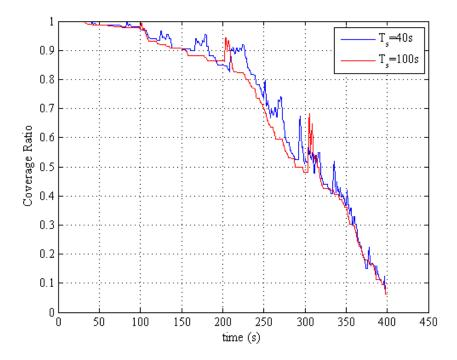


Fig. 9. Coverage ratio over time under different sleep timers

6. Conclusion

In this paper, we proposed an integrated localization and area coverage configuration protocol. In contrast with several existing approaches that addressed the two problems separately, we designed a novel framework where we integrated an improved version of the localization algorithm AT-Dist with the coverage maintenance algorithm CCP. With this unification, CCP will no longer rely on GPS to localize sensors. Simulation results proved the effectiveness of our proposed framework to provide guaranteed coverage and localization. Indeed, beyond a certain anchor density, the proposed framework reaches the same performance as the ideal case wher each deployed node is aware of its exact position. To reach this density with a rather low number of anchors, anchors are permitted to increase their transmission range during the localization phase. The conducted study clearly shows that localization algorithms can be an appropriate and useful alternative to GPS localization for coverage configuration protocols. Integrating these protocols helps to avoid the impracticality and the inaccessibility of the GPS service.

Acknowledgment

The authors extend their appreciation to the Deanship of Scientific Research at King Saud University for funding this work through research group no RGP-1436-002

References

- [1] S. Misra, I. Woungang and S. C. Misra, *Guide to wireless sensor networks*, Springer, 2009. Article (CrossRef Link).
- [2] H. Zhou, T. Liang, C. Xu and J. Xie, "Multi objective coverage control strategy for energy-efficient wireless sensor networks," *International Journal of Distributed Sensor Networks* 2012, 2012. Article (CrossRef Link).
- [3] B. Wang, "Coverage problems in sensor networks: A survey," *ACM Computing Surveys (CSUR)*, vol. 43, no. 4, pp. 32, 2011. <u>Article (CrossRef Link)</u>.
- [4] S. Biaz and Y. Ji, "A survey and comparison on localisation algorithms for wireless ad hoc networks," *International Journal of Mobile Communications*, vol. 3, no. 4, pp. 374-410, 2005. Article (CrossRef Link).
- [5] G. Xing, X. Wang, Y. Zhang, C. Lu, R. Pless and C. Gill, "Integrated coverage and connectivity configuration for energy conservation in sensor networks," *ACM Transactions on Sensor Networks (TOSN)*, vol. 1, no. 1, pp. 36-72, 2005. <u>Article (CrossRef Link)</u>.
- [6] C. Saad, A. Benslimane and J. König, "At-dist: A distributed method for localization with high accuracy in sensor networks," *International journal Studia Informatica Universalis, Special Issue on Wireless Ad Hoc and Sensor Networks*, vol. 6, no. 1, 2008.
- [7] I.K. Altınel, N. Aras, E. Güney and C. Ersoy, "Binary integer programming formulation and heuristics for differentiated coverage in heterogeneous sensor networks," *Computer Networks*, vol. 52, no. 12, pp. 2419-2431, 2008. <u>Article (CrossRef Link)</u>.
- [8] K. Kar and S. Banerjee, "Node placement for connected coverage in sensor networks," *WiOpt'03: Modeling and Optimization in Mobile, Ad Hoc and Wireless Networks*, Sophia Antipolis, France, March 2003.
- [9] J. Wang and N. Zhong, "Efficient point coverage in wireless sensor networks," *Journal of Combinatorial Optimization*, vol. 11, no. 3, pp. 291-304, 2006. <u>Article (CrossRef Link)</u>.
- [10] M. Cardei and D. Z. Du, "Improving wireless sensor network lifetime through power aware organization," *Wireless Networks*, vol. 11, no. 3, pp. 333-340, 2005. <u>Article (CrossRef Link)</u>.
- [11] D.W. Gage, "Command control for many-robot systems," in *Proc. of the Nineteenth Annual AUVS Technical Symposium*, pp. 22-24, 1992.

- [12] L. S. Huang, H. L. Xu, Y. Wang, J. M. Wu and H. Li, "Coverage and exposure paths in wireless sensor networks," *Journal of Computer Science and Technology*, vol. 21, no. 4, pp. 490-495, 2006. Article (CrossRef Link).
- [13] S. Meguerdichian, F. Koushanfar, M. Potkonjak and M. B. Srivastava, "Coverage problems in wireless ad-hoc sensor networks," in *Proc. of the twentieth Annual Joint Conference of the IEEE Computer and Communications Societies*, pp. 1380-1387, 2001. Article (CrossRef Link).
- [14] D. P. Mehta, M. A. Lopez and L. Lin, "Optimal coverage paths in ad-hoc sensor networks," in *Proc. of the IEEE International Conference on Communications*, vol. 1, pp. 507–511, 2003. Article (CrossRef Link).
- [15] S. Kumar, T. H. Lai and A. Arora, "Barrier coverage with wireless sensors," in *Proc. of the 11th annual international conference on Mobile computing and networking*, pp. 284–298, 2005.
 Article (CrossRef Link).
- [16] B. Liu, O. Dousse, J. Wang and A. Saipulla, "Strong barrier coverage of wireless sensor networks," in *Proc. of the 9th ACM international symposium on Mobile ad hoc networking and computing*, pp. 411-420, 2008. Article (CrossRef Link).
- [17] P. Balister, B. Bollobas, A. Sarkar and S. Kumar, "Reliable density estimates for coverage and connectivity in thin strips of finite length," in *Proc. of the 13th annual ACM international conference on Mobile computing and networking*, pp. 75-86, 2007. Article (CrossRef Link).
- [18] X. Bai, C. Zhang, D. Xuan, J. Teng and W. Jia, "Low-connectivity and full-coverage three dimensional wireless sensor networks," in *Proc. of the tenth ACM international symposium on Mobile ad hoc networking and computing*, pp. 145-154, 2009. Article (CrossRef Link).
- [19] M. Franceschetti, M. Cook and J. Bruck, "A geometric theorem for wireless network design optimization," *Caltech University*, *Pasadena*, *CA*, Paradise Tech. Rep, 2002.
- [20] S. Slijepcevic and M. Potkonjak, "Power efficient organization of wireless sensor networks," in *Proc. of the IEEE International Conference on Communications*, vol. 2, pp. 472-476, 2001. Article (CrossRef Link).
- [21] D. Tian and N. D. Georganas, "A coverage-preserving node scheduling scheme for large wireless sensor networks," in *Proc. of the 1st ACM international workshop on Wireless sensor networks and applications*, pp. 32-41, 2002. <u>Article (CrossRef Link)</u>.
- [22] H. Zhang and J. C. Hou, "Maintaining sensing coverage and connectivity in large sensor networks," *Ad Hoc & Sensor Wireless Networks*, vol. 1, no. 1-2, pp. 89-124, 2005. Article (CrossRef Link).
- [23] Y. Shang, W. Ruml, Y. Zhang and M.P.J. Fromherz, "Localization from mere connectivity," in *Proc.* of the 4th ACM international symposium on Mobile ad hoc networking and computing, pp. 201-212, 2003. Article (CrossRef Link).
- [24] L. Doherty, K. S. J. Pister and L. El Ghaoui, "Convex position estimation in wireless sensor networks," in *Proc. of the twentieth Annual Joint Conference of the IEEE Computer and Communications Societies*, vol. 3, pp. 1655-1663, 2001. <u>Article (CrossRef Link)</u>.
- [25] D. Niculescu and B. Nath, "Ad hoc positioning system (aps)," in *Proc. of the IEEE Global Telecommunications Conference*, vol. 5, pp. 2926-2931, 2001. <u>Article (CrossRef Link)</u>.
- [26] T. He, C. Huang, B. M. Blum, J. A. Stankovic and T. Abdelzaher, "Range-free localization schemes for large scale sensor networks," in *Proc. of the 9th annual international conference on Mobile computing and networking*, pp. 81-95, 2003. Article (CrossRef Link).
- [27] H. Wymeersch, J. Lien and M. Z. Win, "Cooperative localization in wireless networks," in *Proc. of the IEEE*, vol. 97, no. 2, pp. 427-450, 2009. <u>Article (CrossRef Link)</u>.
- [28] B. Li, N. Wu, H. Wang, P. H. Tseng and J. Kuang, "Gaussian message passing-based cooperative localization on factor graph in wireless networks," *Signal Processing*, vol. 111, pp. 1-12, 2015. Article (CrossRef Link).
- [29] B. W. Parkinson and J. Spilker, *Progress In Astronautics and Aeronautics: Global Positioning System: Theory and Applications*, Aiaa, 1996.
- [30] D. Niculescu and B. Nath, "Ad hoc positioning system (aps) using AOA," in *Proc. of the 7th twenty-Second Annual Joint Conference of the IEEE Computer and Communications*, vol. 3, pp. 1734-1743, 2003. Article (CrossRef Link).

- [31] N. Bulusu, J. Heidemann and D. Estrin, "GPS-less low-cost outdoor localization for very small devices," *IEEE Personal Communications*, vol. 7, no. 5, pp. 28-34, 2000. <u>Article (CrossRef Link)</u>.
- [32] M. Shon, M. Jo and H. Choo, "An interactive cluster-based MDS localization scheme for multimedia information in wireless sensor networks," *Computer communications*, vol. 35, no. 15, pp. 1921-1929, 2012. Article/CrossRef Link).
- [33] I. Mahjri, A. Dhraief, I. Mabrouki, A. Belghith and K. Drira, "The Coverage Configuration Protocol under AT-Dist Localization," in *Proc. of the 5th International Conference on Ambient Systems, Networks and Technologies (ANT-2014)*, Procedia Computer Science, vol. 32, pp. 141-148. Article/CrossRef Link).
- [34] A. Dhraief, I. Mahjri and A. Belghith, "A performance evaluation of the coverage configuration protocol under location errors, irregular sensing patterns, and a noisy channel," *International Journal of Business Data Communications and Networking*, vol. 8, no. 3, pp. 28-41, 2012. Article (CrossRef Link).
- [36] A. Abdelkarim, A. Benslimane, I. Mabrouki and A. Belghith, "Secat-dist: A novel secure at-dist localization scheme for wireless sensor networks," *IEEE Vehicular Technology Conference*, pp. 1-5, 2012. Article (CrossRef Link).



Imen Mahjri is currently a PhD student jointly at the National School of Computer Sciences (ENSI), University of Manouba, Tunisia and the National Institute for Applied Sciences (INSA), University of Toulouse, France. She received her Master of Science and her Main Engineering Diploma both in computer science from the National School of Computer Sciences respectively in 2011 and 2013. Her research interests include coverage, connectivity and localization in wireless sensor network as well as the autonomic management of mobile ad hoc networks. Chourouk Hammami is currently pursuing her PhD at the National School of Computer Sciences (ENSI), University of Manouba, Tunisia.



Dr. Amine Dhraief received his Master of Science in Computer Science from the National School of Computer Sciences (ENSI), the University of Manouba, Tunisia in 1996 and his PhD in computer science from Telecom Bretagne, France in 1999. He is currently an Assistant Professor of Computer Science at the University of Manouba, Tunisia. He is also a researcher at the HANA Lab, University of Manouba, Tunisia. His current research interests include mobile and ubiquitous computing, machine-to-machine communications and information-centric networking. He is the author of more than 40 articles and papers in refereed journals and international conferences. He is an IEEE member and the Tunisian IEEE ComSoc Chapter treasurer.



Dr. Abdelfettah Belghith received his Master of Science and his PhD degrees in computer science from the University of California at Los Angeles (UCLA) respectively in 1982 and 1987. He is since 1992 a full Professor at the National School of Computer Sciences (ENSI), University of Manouba, Tunisia. He is currently on a sabbatical leave at King Saud University, Saudi Arabia. His research interests include computer networks, wireless networks, multimedia Internet, mobile computing, distributed algorithms, simulation and performance evaluation. He runs several research projects in cooperation with other universities, research laboratories and research institutions. He is the Past chair of the IEEE Tunisia section, the chair of the IEEE ComSoc and VTS Tunisia Chapters, and the Director of the HANA Research Laboratory (www.hanalab.org) at the National School of Computer Sciences. He published more than 300 research papers in international journals and conference proceedings.



Dr. Hassan Mathkour is a currently a Professor in the department of computer science, the College of Computer and Information Sciences, King Saud University, Riyadh, Saudi Arabia. He obtained his PhD from the University of Iowa, USA. His research interests include: Intelligent systems, Peer-to-Peer systems, Modeling and Analysis, database management systems, data mining, Knowledge management, e-learning, and bioinformatics. He has over 100 research articles in journals and conferences. He held several administration posts including: Dean, associate dean, department chair, a director of the research center, and the head of a joint PhD program. He also serves as an IT consultant.